Clean Ohio Applicant Workshop

October 3, 2022



MID-OHIO REGIONAL MORPC PLANNING COMMISSION

District 3 Liaison & OPWC Representative



District 3 Staff - Franklin County

Edwina Teye

Office: 614-233-4233 Email: <u>eteye@morpc.org</u>

Mid-Ohio Regional Planning Commission 111 Liberty Street, Suite 100 Columbus, OH 43215 District 3 Program Representative

Jennifer Kline

Phone: 614-752-8118

Email: <u>Jennifer.kline@pwc.ohio.gov</u>

Ohio Public Works Commission





Clean Ohio Conservation Program Statewide - \$37.5 million



PURPOSE:

- Purchase of open spaces & the cost to make them accessible to the public
- Protection of stream corridors & areas along waterways that provide wildlife habitat & reduce erosion

WHO CAN APPLY?

MATCH WHO AWARDS FUNDS?

Local governmentsAtPark & joint recreation districtsleaConservancy districts25%Soil & Water Conservancy DistrictsNon-profits

AtEach PWIC will appoint an 11 member localleastNRAC - Natural Resources Assistance Council25%NRAC reviews based on uniform statewide criteria

NRAC sends recommended projects to OPWC for approval

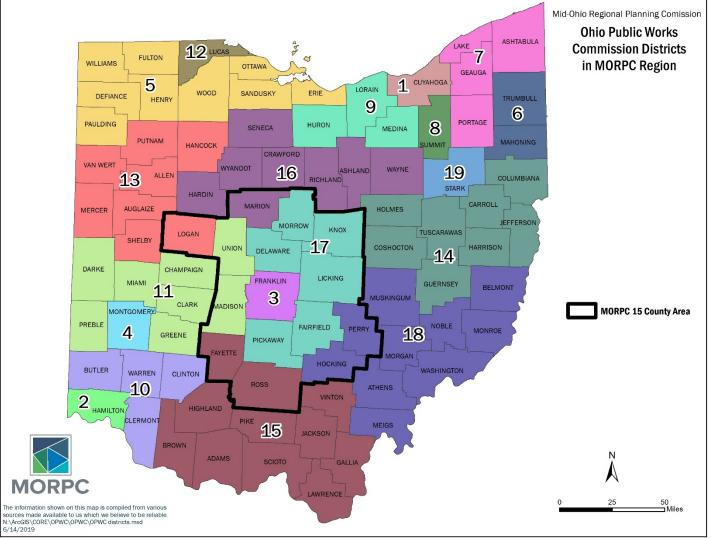
SPECIAL EMPHASIS:

- Protect habitat for rare, threatened or endangered species
- Preserve high quality wetlands & other scarce natural resources
- Preserve streamside forests, natural stream channels
- Provide safe areas for fishing, hunting & trapping



19 PWIC Districts





DISTRICT 3



A project located in part of a subdivision that is located outside of Franklin County is deemed a part of the district in which the population is greatest.



- 9 members appointed by:
 - 2 Franklin County Commissioners
 - 2 Mayor of City of Columbus
 - 2 Other Municipalities
 - 2 Franklin County Township Association
 - 1 Private Sector appointed by 8 PWIC members
- Members serve 3-year terms per ORC 164.04

Composition of NRAC*

- 11 members
- 1 member appointed to represent the district PWIC
- 1 member appointed by Franklin Soil & Water District
- 9 members selected from <u>five</u> groups:

Group 1Political JurisdictionsGroup 2Environmental groupsGroup 3Park SystemGroup 4Agriculture & ForestryGroup 5Business, Realtors & Planning

• Terms are 3 years

* Natural Resources Assistance Council





Natural Resources Assistance Council District 3 – Members



<u>Group</u> PWIC Soil &Water	<u>Council Member</u> Karl Craven Kyle Wilson	Community Organization Public Works Integrated Community Franklin Soil & Water Conservation District
1	Laura Ball	City of Westerville
1	Stephen Farst	City of Groveport
2	Nathan Johnson	Ohio Environmental Council
2	Terry Seidel	The Nature Conservancy
2	Jim Palus	Friends of the Lower Olentangy Watershed
3	Shannon Sorrell	Whitehall Parks & Recreation
3	Steve Studenmund	Metro Parks
4	Tyler Stevenson	ODNR Division of Forestry
5	Matthew Brown	Franklin County Economic Dev. & Planning

- 1 Local Gov't
- 2 Env. Org/Agency
- 3 Park System
- 4 Ag./Forestry
- 5 Business/ Planning

The Role of the NRAC*

- Develop local criteria
- Review & score applications
- Recommend project approval
- Forward applications to OPWC for implementation & award of funds

*Natural Resources Assistance Council







Clean Ohio Conservation Fund District 3 – Franklin County





District 3 - COCF Awards



Round 16

Applicant	Project Name Total Project Cost	Total Project Cost	COCF Amount Requested	Total COCF
Hilliard	Clover Groff Run Restoration Phase II	\$1,321,660	\$594,747	\$594,747
Metro Parks	Schleppi Run Acquisition	\$3,377,350	\$1,688,675	\$1,688,675
Columbus	Big Walnut South Clean Protection	\$437,000	\$304,000	\$304,000
Columbus	West Franklinton Greenspace Project	\$947,000	\$620,000.00	\$620,000.00

Total

\$6,083,010

\$3,207,422

District 3 - COCF Funds 2023





Round 17

SCHEDULE – ROUND 17



- Step 1: Preliminary Screener December 9
- Step 2: Applicant Presentations January 9
- Step 3: Applications Due March 10
- **Step 4: Site Visits** March 23 (rain date March 27)
- Step 5: Application Scoring Session April 6
- Step 6: Awards Final Action May 1
- Funds available: By July 1

Step 1: Preliminary Screener





Deadline: December 9, 2022

District 3



Round 17 – Preliminary Screener

- Complete pages 1-3
 - Electronic Copy
- Submit to: Edwina Teye | 614-233-4233 | eteye@morpc.org

Mid-Ohio Regional Planning Commission | 111 Liberty Street, Suite 100 | Columbus, OH 43215

Preliminary Screener





DISTRICT 3 - PRELIMINARY SCREENER

(Franklin County, Ohio)

CLEAN OHIO CONSERVATION FUND - ROUND 17

Applicant Name:	(County, municipal corporation, township, conservancy district, nonprofit organization, etc.)
Project Name:	
Type of Project: (√ one)	Land Acquisition Property Owner Owner(s)
	Address:Parcel #:
	Has <u>anyone</u> contacted the property owner about acquisition? YES If yes, who contacted the property owner?
	Date of contact:
	Is the property owner willing to cooperate with the applicant?
	D NO
	Riparian Corridor/Watershed Protection & Enhancement
Applicant Contact:	
Address:	Street

Preliminary Screener



Part 1: Project Description

- Purpose
- (Provide a general description)
- Location
- Project Components
- Status of Easements or Acquisition
- Include Photos & Map of Project Area



(map and photos must clearly identify project limits and adjacent existing amenities)







PART 2: ESTIMATED TOTAL PROJECT COST:

(25% match required)

Local Match	\$	
Other Match (specify all sources)	\$	
Clean Ohio Grant Requested Estimated Total Project Costs Who provided this cost estimate?	<mark>\$</mark>	
who provided this cost estimate?	(Name, Title, Agency)	
	(Phone Number)	

Preliminary Screener



PART 3: PROJECT EMPHASIS

- A. Open Space Acquisition (Sec. 164.22 A)
- B. Riparian Corridors or Watershed Protection & Enhancement (Sec. 164.22B)
- C. Other Characteristics: ($\sqrt{}$ if applicable)

C. <u>Other Characteristics: (√if applicable)</u>

- ___accelerates untreated water runoff?
- ___encourages invasive non-native species?
- ____funds current legal obligations (such as fines, penalties, litigation expenses, <u>mitigation</u> or reclamation) under state or federal laws or local ordinances or achieves a stormwater permit or other requirement associated with a private development or redevelopment project?
- ____funds facilities other than those required to provide public access to or use of open space?
- ____funds facilities for active recreation, such as tennis courts, ball fields or recreation centers?
- ____funds storm water facilities as primary purpose?
- ___funds facilities or improvements (other than invasive species removal) on an easement?

If <u>Yes</u> to any of the above in <u>C</u>, the project is <u>ineligible</u>. Please see <u>Eligible Costs</u> on the OPWC webpage.

Preliminary Screener

• PART 3: PROJECT EMPHASIS - A

<u>Acquire land for</u>: (passive not active recreation)

- passive parks
- public forests
- wetland preservation or restoration
- natural areas protecting endangered species
- other natural areas
- connecting greenway corridors
- to enhance educational opportunities/physical links to schools
- constructs or enhances facilities to make open space accessible
- permanent publicly accessible conservation easement



- PART 3: PROJECT EMPHASIS B
- Riparian Corridors/Watershed Protection & Enhancement
- establishes & maintains riparian buffers with native vegetation
- restores permanent natural stream channels using natural channel design principles
- restores & maintains natural function of the floodplain such as through the removal of streamside levees
- removes artificial in stream structures such as lowhead dams and old bridge piers
- employs & maintains "Best Management Practices" to improve water quality





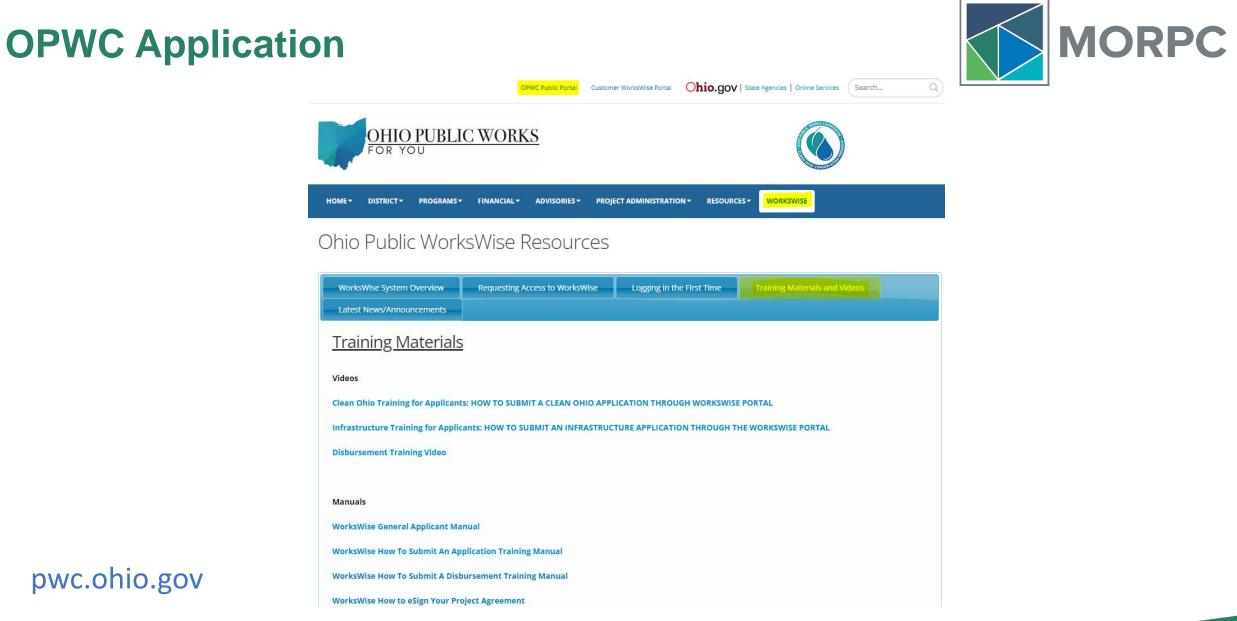
Applicants will be invited to present a brief project summary to the NRAC on

January 9, 2023

Step 2: OPWC Application



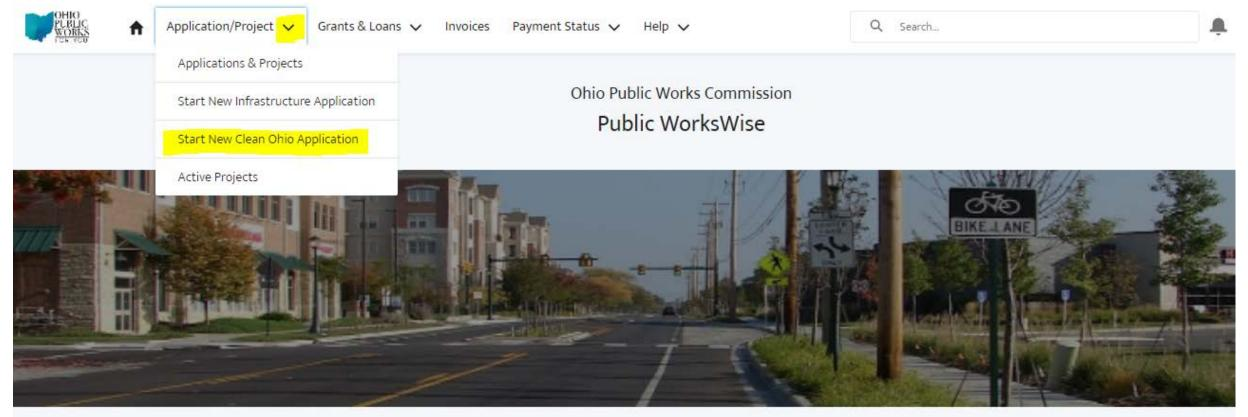




pwc.ohio.gov

OPWC Application





Welcome to the new home of the Ohio Public Works Commission WorksWise

Please note, if you are looking to Pay An Invoice electronically, please find your invoice here

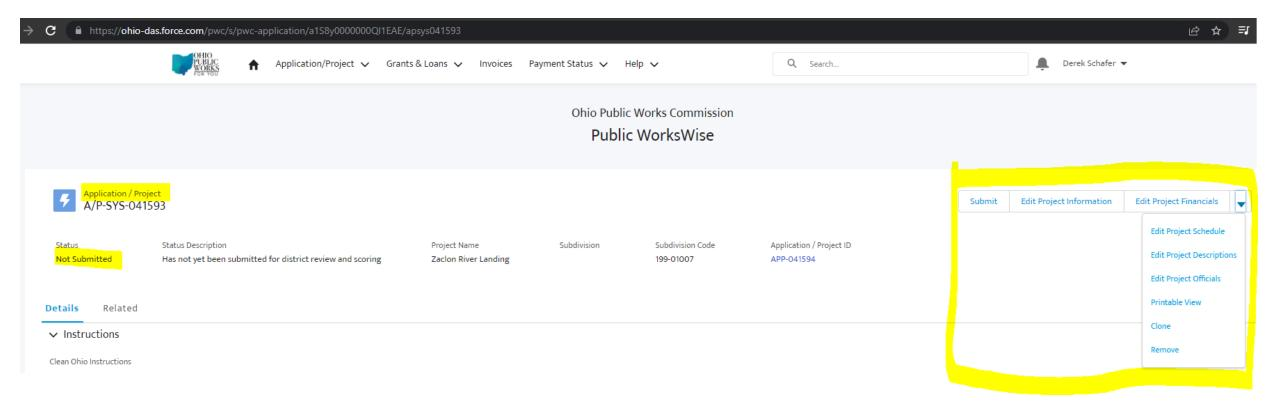
OPWC Application



C https://ohio-das.force.com/pwc/s/c	createrecord/New_Clean_Ohio_Application_Applicant			년 🖈 🗐 🛛
PLAC PLACE FOR TOO	Application/Project ∨ Grants & Loans ∨ Invoices Payment Status ∨ H	lelp 🗸	Q Search	🔔 Haley Ingram 🔻
		: Works Commission C WorksWise		
	New Clean	Ohio Application		
NOTE: New Application To quickly start a new application, fill out the follow	ving fields and choose 'Confirm'. You can then complete the application at your leisure.			
* Project Name		* Project Type 👩 None		•
* Subdivision 1		Prior Project Number		
Search Accounts		2		
* <mark>Project Zip Code</mark>				
		Confirm		

OPWC Application





Step 3: District 3 Application





Deadline: March 10, 2023

District 3: Round 17 Application



Parts 1-6 required

Applications are to be submitted though OPWC Public WorksWise web portal

Please go to the **Public WorksWise training page** to request a login and view training videos.

Application Package



OPWC Application – to be accessed through Workwise Portal

District 3 Application (to be submitted as an attachment in Workwise Portal)

Part 1: Submission Checklist

Part 2: Application Evaluation Criteria

Part 3: Cost EstimatesPart 4: Required CertificationsPart 5: Maps & PhotosPart 6: Supportive Documentation

PART 1: SUBMISSION CHECK LIST



• Must be signed by a Certifying Representative

1.	[]	OPWC Application for Financial Assistance

- 2. [] District 3 Round 17 Applicant Evaluation Criteria
- 3. [] Formal, Detailed Cost Estimate by Certified Individual
- Appraisal Report Appraisals must follow OPWC Standards & Procedures for Appraisal Reporting for Round 17
- 5. [] Approved Authorizing Legislation by governing body of the applicant
- 6. [] Certification of Local Match signed by applicant's chief financial officer
- 7. [] Cooperation Agreement (if multi-jurisdictional)
- Resolution of Support refer to ORC 164.23 (B)(1)
- 9. [] Map Defining Geographic Scope of Project
- 10. [] Photographs of the Project Site
- 11. [] Supportive Documentation- letters, newspaper articles, etc.
- 12. [] Non-Profits attach a copy of your IRS 501(c)(3) certification

I understand the staff administrative fee for the Clean Ohio Conservation Fund program is funded from a contribution of up to 1% of the original award.

Part 2: Applicant Evaluation Criteria





Part 2: Applicant Evaluation Criteria

Part 1- Project Emphasis (Questions 1-13) Part 2 - Local Coordination & Support (Questions 14 - 20) Part 3 - Additional Criteria (Questions 21 - 26) **Part 4 – Contact with property owner** (Questions 27)

Evaluation criteria can be found under Methodology Clean Ohio Conservation Fund - MORPC - MORPC



Part 1: PROJECT EMPHASIS



- Check <u>all</u> criteria that apply
- Provide brief description & documentation
- If no written description or documentation (no points)

PART 1: NRAC Scoring



Local Priorities for Project Emphasis

Each of the <u>13 questions</u> can receive a raw score of between 0-5 points.

- * High Interest weight of <u>10</u>
- * Medium Interest weight of <u>6</u>
- * Low Interest weight of <u>2</u>

Total weighted points possible = 370 (then /5)

Maximum score Part 1 = <u>78 points</u> (32% of total)

HIGH INTEREST (weight of 10)



- Protect rare species or preserve viable habitat for plants & animals (question 3)
- Preserve wetlands or scarce natural resources (question 4)
- Enhance educational opportunities & provide physical links to schools (question 5)
- Part of a stream/watershed plan (question 9)

MEDIUM INTEREST (weight of 6)



- Preserve or restore water quality & natural features (question 6)
- Reduce or eliminate non-native, invasive species of plants or animals (question 7)
- Fee simple acquisition of land or acquire conservation easements (question 11)
- Restore or preserve headwater streams (question 12)
- Restore & preserve aquatic biological communities (question 13)

LOW INTEREST (weight 2)



- Support comprehensive open space planning (question 1)
- Enhance economic development in lower income areas that rely on recreation & eco-tourism (question 2)
- Proper management of areas where fishing can preserve a balanced natural ecosystem (question 8)
- Provide multiple recreational, economic & aesthetic preservation benefits (question 10)

Part 2: Local Coordination & Support



- Provide written response to each question
- Provide documentation where needed:
 - Copy of appraisal
 - Agencies involved
 - Long term operation maintenance plan

Part 2: NRAC Scoring: Local Coordination & Support



- 14. Matching funds includes land donation (max. pts = 30)
- 15. Level of coordination (max. pts =6)
- 16. Level of conservation coordination (max. pts =3)
- 17. Community benefits (max. pts = 9)
- 18. Extent of public access (max. pts =5)
- 19. Operation/Maintenance (max. pts = 10)
- 20. Cost per acre/linear ft of Clean Ohio funds (max. pts=6)

Maximum score Part 2 = 69 points (29% of total)

Part 3: NRAC Scoring (Additional Criteria)



- 21. Riparian Buffer (max. points = 12)
- 22. Regional Significance (max.points = 12)
- 23. Natural Resource Viability (max. points = 15)
- 24. Urban Environment (max. points = 5)
- 25. Other Relevant Factors (max. points = 20)
- 26. Economic condition of applicant (max. points = 10)

Maximum score Part 3 = 74 points (31% of total)

Part 3 (Additional Criteria)

Provide documentation where needed:

* 23. List of threatened or endangered species

Natural Heritage Inventory (NHI)

(* provided by ODNR or other qualified entity)

Part 4: Communications with Landowner



27.

Communications by phone, person or email with landowner(s) (5 points)

Letter of intent to purchase from the landowner(s) (10 points)

Signed purchase agreement with the landowner(s) or ownership of the land (20 points)

• Maximum score Part 4 = <u>20 points</u> (8% of total)

NRAC SCORING METHODOLOGY (Final Score)



Part 1: Project Emphasis	78
Part 2: Local Coordination & Support	69
Part 3: Additional Criteria	74
Part 4: Communication	<u>20</u>
TOTAL MAXIMUM POINTS	241

Part 3: COST ESTIMATE









Construction

or

Restoration

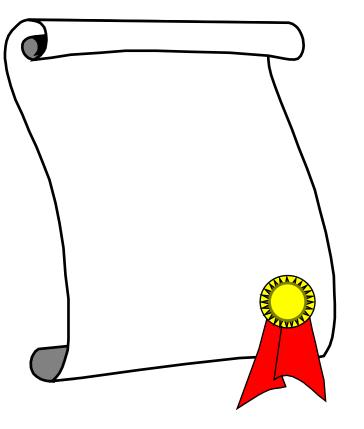
(Formal detailed cost estimate)

Land Acquisition

(Summary of Appraisal)

Part 4: Required Certifications/Agreements









- Authorizing legislation
- Cooperation agreement
- Resolution of support
- Certification of local match

Part 5: Maps and Photos






Part 6: Supportive Documentation



- Communications with Landowner(s)
- Letter of Intent from Landowner(s)
- Signed Purchase Agreement with Landowner(s)



Round 17 – Program Policies



1. In-Kind Contributions

In-kind contributions required by local ordinances, resolutions or rules are not eligible and will not considered as part of local match

2. Donation of Easements

The donation of an easement other than those required above considered as a private contribution.

The value of the easement determined by the appraisal which accompanies the application

3. <u>Score Tie Breakers</u>

1st tie breaker – project with highest % of match dollars

2nd tie breaker – project receiving the most points under 'community benefits.

4. No time Extension

No time extensions will be granted. Due no later than 5.00p.m. on the date of the application deadline

5. Last Project Offered Partial Funding

Applicants have thirty days from the time of the award to decide to accept the partial funds or turndown the funds and reapply the next round

Round 17 – Program Policies cont'd



6. Minimum Points

Projects that obtain 50% or less of the total possible maximum points will only be funded in full or part upon a majority vote of NRAC members and if funds are available.

7. Appraisal

Application shall be accompanied by an Appraisal Report or a Restricted Appraisal Report by an appraiser who is a certified general real estate appraiser holding a current certificate as issued by the Ohio Department of Commerce and is also an Ohio Department of Transportation (ODOT) Prequalified Appraiser

8. Clean Ohio Signage

All funded District 3 projects are encouraged but not required to erect signage following District 3 signage guidelines. The cost of a sign is reimbursable.

9. Purchase Price

Justification must be provided to the NRAC for any acquisition contemplated above the appraised value but cannot exceed 5%. Any difference greater than 5% must be paid for with other funding outside the project.

10. Life Estate

The Ohio Revised Code allows the Clean Ohio Greenspace Conservation Program to acquire properties with life estates. In a life estate, two or more people each have an ownership interest in a property, but for different periods of time.





Long Term Ownership & Control Requirements:

- Land, or rights in land acquired shall remain in the ownership and control of the grant recipient in perpetuity
- Future transfer of ownership <u>must be approved</u> in writing by Director of OPWC.
- Must record deed restrictions or conservation easements as stated in application





Policy clarifications:

- The cost of property or conservation easements acquired with COCF \$ may exceed its appraised value only by 5% and the applicant must be able to justify the higher cost to their NRAC & OPWC.
- Value of future costs for monitoring conservation easements, deed restrictions or maintenance is <u>not</u> an eligible cost to meet the minimum 25% local match requirement.
- If you erect signage on your Clean Ohio site, you will be required to put OPWC's new Clean Ohio logo on the sign



Administrative Fees



- OPWC provides funding for program administration but does not cover indirect costs.
- MORPC requests an administrative fee of up to 1% of the award amount to cover indirect costs.
- Outlined on Application Submission Checklist signed by CEO and the Local Match form signed by the chief financial officer





Clean Ohio Conservation Fund - MORPC - MORPC

https://www.pwc.ohio.gov/

How to Apply Eligible Projects Clean Ohio Law Advisories

Questions





Edwina Teye, Ph.D.

Senior Planner Mid-Ohio Regional Planning Commission

T: 614.233.4233 <u>eteye@morpc.org</u> 111 Liberty Street, Suite 100 Columbus, OH 43215



Jennifer Kline, MBA

Program Administrator Ohio Public Works Commission

T: 614.752.8118 jennifer.kline@pwc.ohio.gov

CONS