

Presentation at 5:30 p.m.

## WHAT IS THE TIP?

#### Transportation Improvement Program

The Transportation Improvement Program (TIP) is the four-year program of projects and strategies implementing the near-term priorities in the Metropolitan Transportation Plan (MTP).



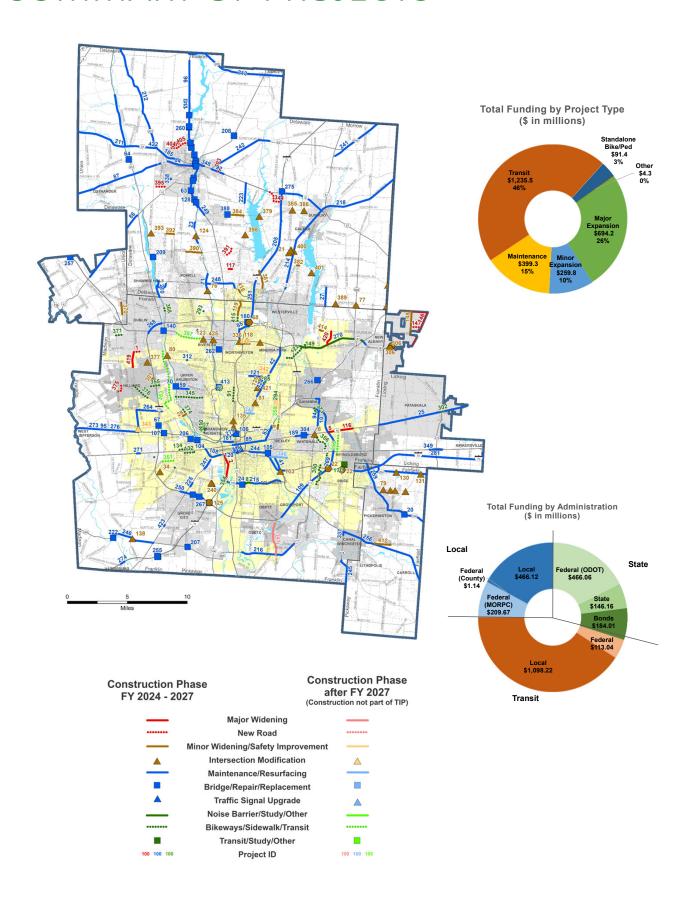
#### The TIP:

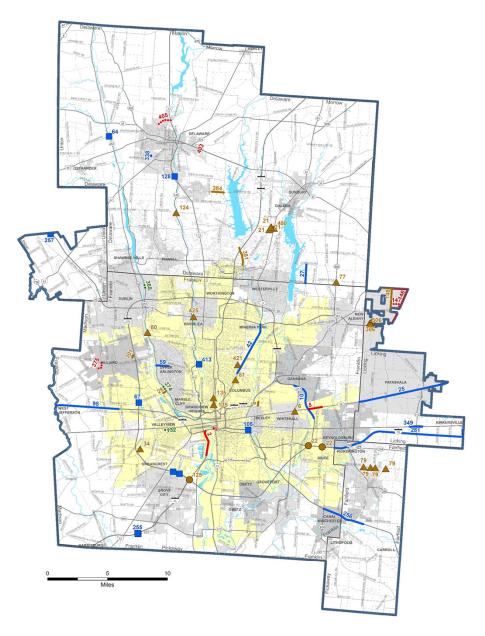
- Identifies federal, state, and local funding sources committed to each project and strategy in each year.
- Can only include projects identified in the MTP.
- Is constrained by available funding.
- Requires approval by MORPC, the state, and U.S. Department of Transportation.
- Is updated every two years and amended quarterly.
- Is analyzed for impacts on air quality and disadvantaged populations.


A project or strategy must be in the TIP before it can use federal funds.

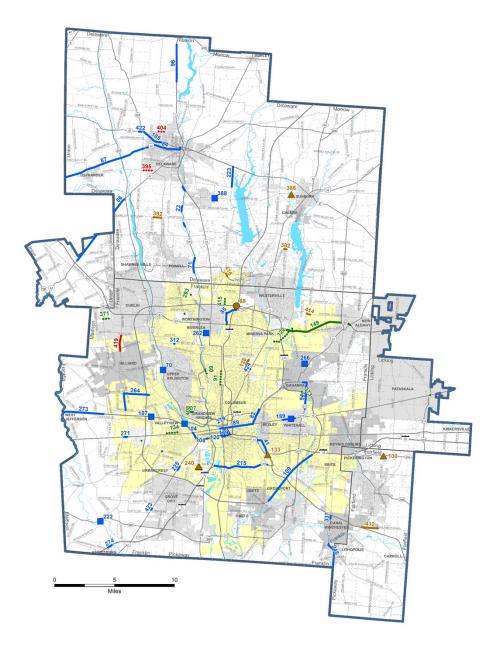


## SUMMARY OF PROJECTS

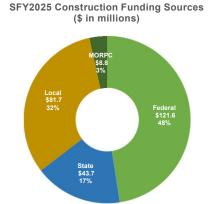


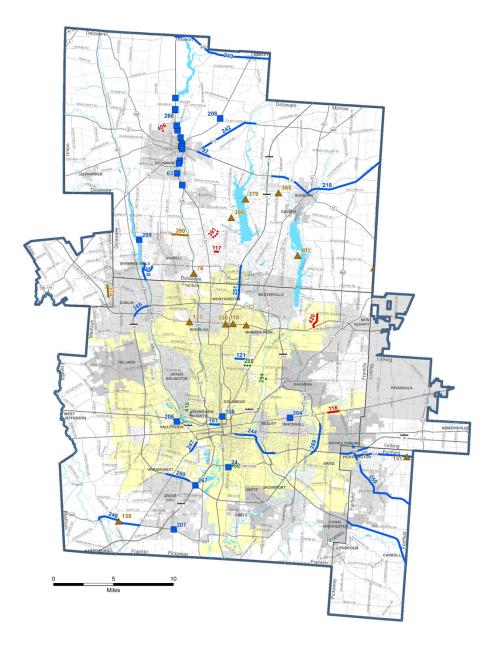







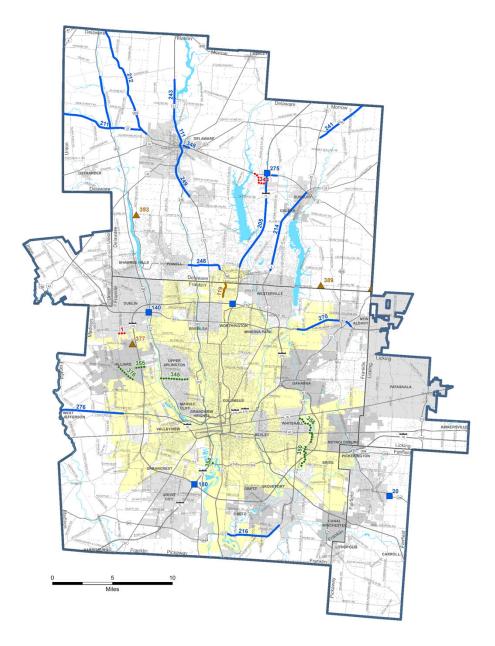








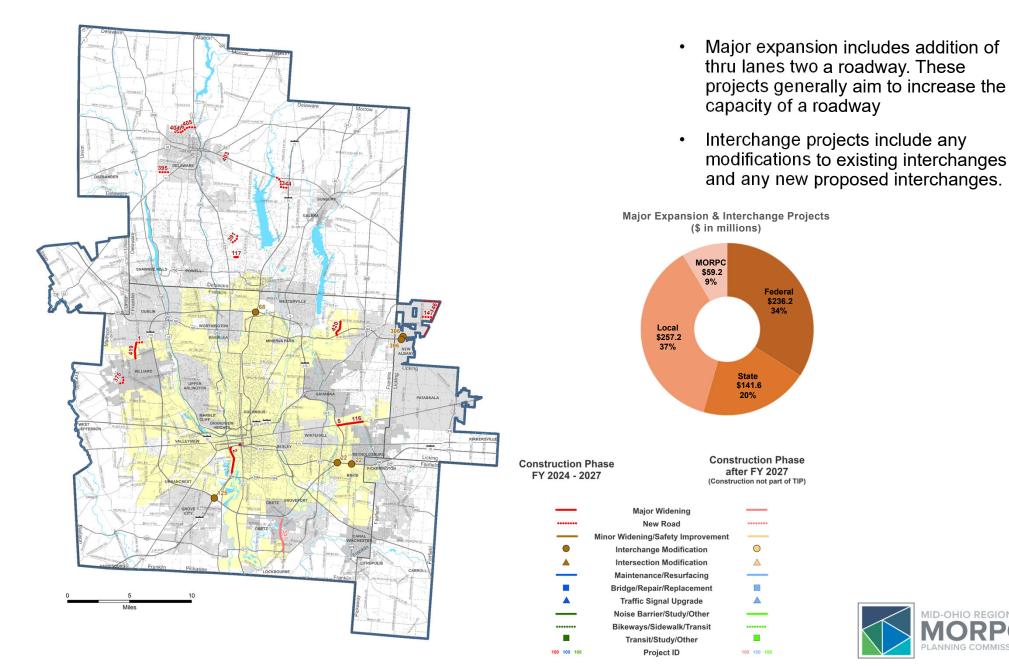






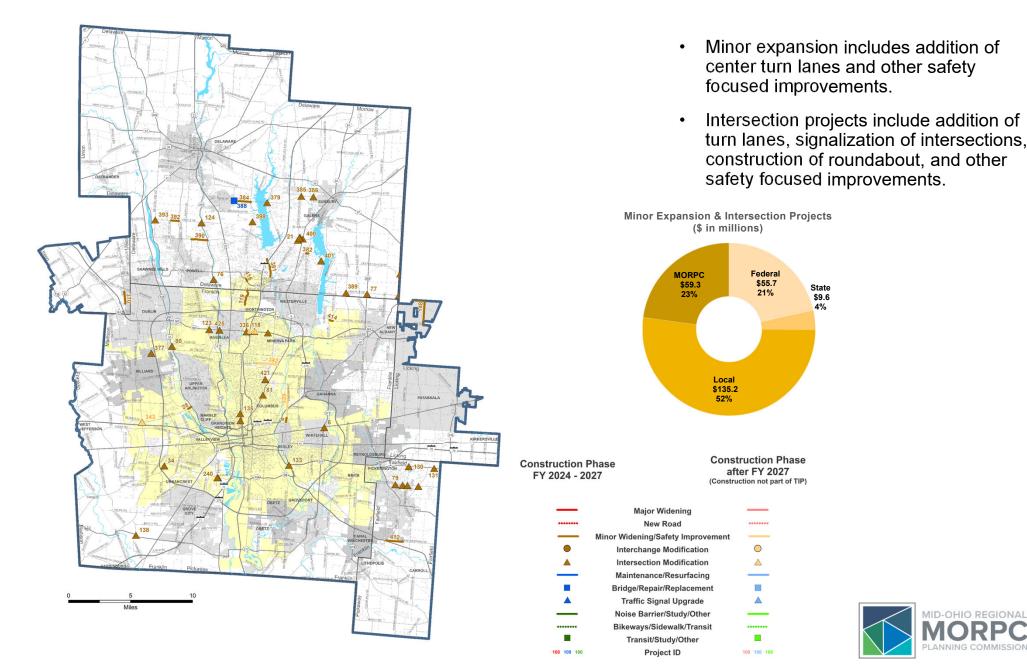


#### MAJOR EXPANSION & INTERCHANGE PROJECTS

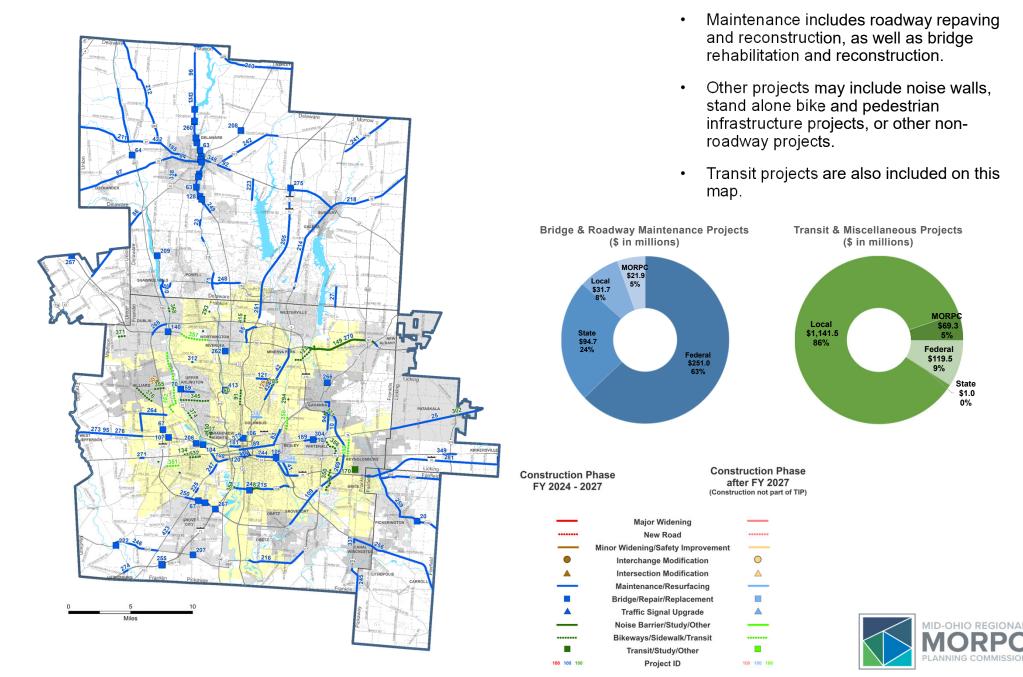




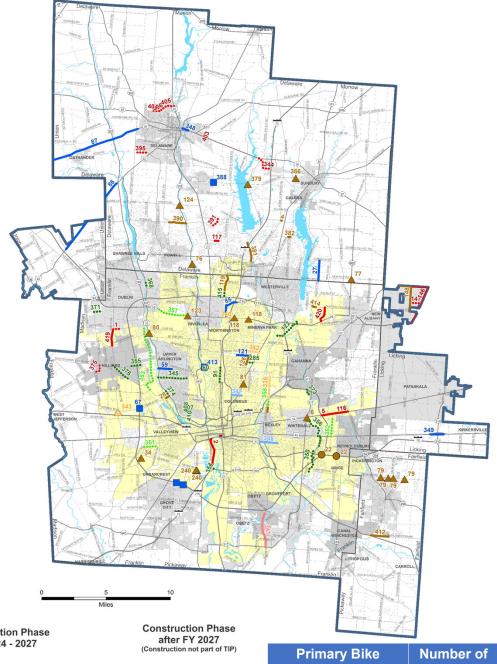
#### MINOR EXPANSION & INTERSECTION PROJECTS



### MAINTENANCE, TRANSIT & OTHER PROJECTS



### PROJECTS WITH BICYCLE COMPONENTS

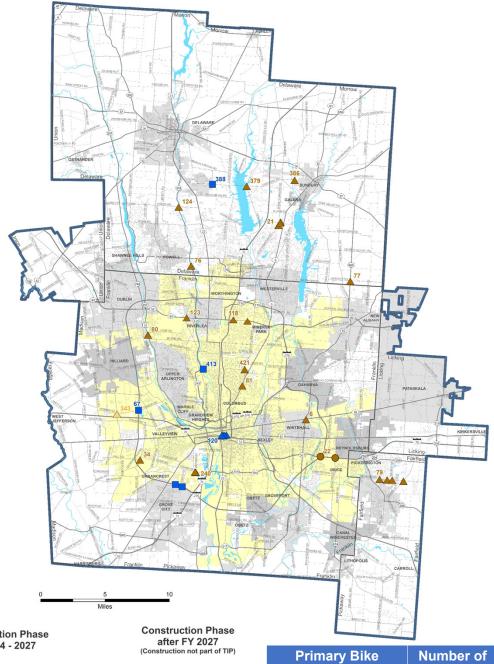


**Construction Phase** FY 2024 - 2027

_	Major Widening	
•••••	New Road	•••••
	Minor Widening/Safety Improvement	
	Interchange Modification	
	Intersection Modification	
_	Maintenance/Resurfacing	_
	Bridge/Repair/Replacement	
	Traffic Signal Upgrade	
_	Noise Barrier/Study/Other	
•••••	Bikeways/Sidewalk/Transit	•••••
	Transit/Study/Other	
100 100 100	Project ID	100 100 100

Primary Bike Component	Number of Projects	Total Miles
Bike lanes	6	4.30
Bike Signage	1	
Maybe - TBD	9	
Multi-use path	51	30.45
Multi-use path on 2 sides	5	5.66
Other	2	
Shared-lane marking/Sharrows	1	
Widen Shoulder	3	
Yes – Type TBD	7	

### PROJECTS WITH PEDESTRIAN COMPONENTS



**Construction Phase** FY 2024 - 2027

_	Major Widening	
•••••	New Road	•••••
_	Minor Widening/Safety Improvement	
	Interchange Modification	
	Intersection Modification	
_	Maintenance/Resurfacing	_
	Bridge/Repair/Replacement	
	<b>Traffic Signal Upgrade</b>	
_	Noise Barrier/Study/Other	_
•••••	Bikeways/Sidewalk/Transit	•••••
	Transit/Study/Other	
100 100 100	Project ID	100 100 100

Primary Bike Component	Number of Projects	Total Miles
ADA curb ramps	2	
Maybe - TBD	8	
Modify existing facilities	3	2.40
Multi-use path	33	15.70
Multi-use path on 2 sides	5	2.96
Other	2	
Pedestrian signals	2	
Sidewalk on 1 side	6	
Sidewalk on 1 side, MUP on 1 side	17	8.39
Sidewalk on 2 sides	6	2.20
Widen Shoulder	3	
Yes – Type TBD	7	

#### PERFORMANCE MEASURES

- been established for seven key areas (safety, infrastructure condition, congestion, system reliability, freight movement and economic vitality, environmental sustainability, and reduced project delivery delays), and MPOs are required to establish performance targets in support of these national goals.
- The 2024-2027 TIP includes a summary of projects which will support efforts to meet the performance targets established by MORPC.

#### **MORPC TIP Projects Improving Safety**

Projects funded with HSIP \$	HSIP \$ (Millions)	Projects funded without HSIP\$	Non-HSIP \$ (Millions)
50	\$108.9	13	\$95.8

## MORPC TIP Projects Improving Travel Time Reliability

Road Type	Number of Projects	Project Costs (millions)
Interstate	8	\$288.2
Non-Interstate NHS	7	\$118.7

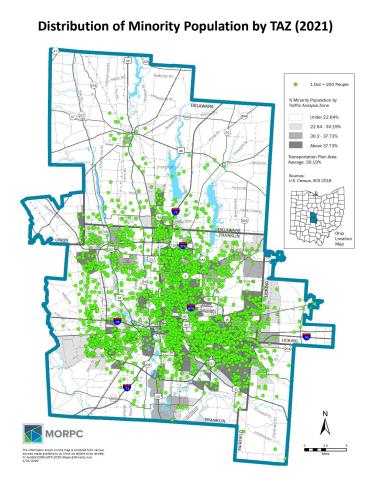
#### **MORPC TIP Pavement and Bridge Projects**

Pavement Projects	Number of Projects	Lane Miles	Project Costs (millions)
Interstate	12	289	\$185.2
Non-Interstate	29	201	\$161.7
Bridge Projects	Number of Projects	Number of Bridges	Project Costs (millions)
NHS	25	90	\$255.6

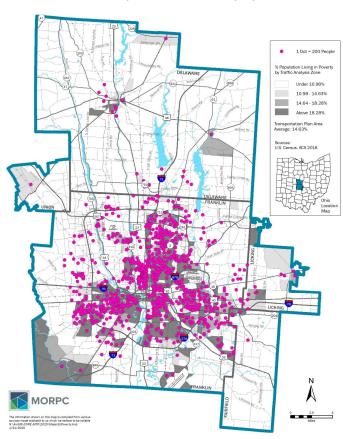


#### EVIRONMENTAL JUSTICE ANALYSIS

- The TIP is required to evaluate the nature, extent, and incidence of probable favorable and adverse human health or environmental impacts of the program upon minority or lowincome populations.
- Appendix 3 of the TIP provides detailed technical environmental justice analysis to identify any disproportional impacts of the TIP as a whole. The analysis shows that there are not any disproportional impacts.



#### Distribution of Population in Poverty by TAZ (2021)





### TRANSIT PROJECTS



## Who is CORPO?

#### Central Ohio's Rural Transportation Planning Organization (RTPO)

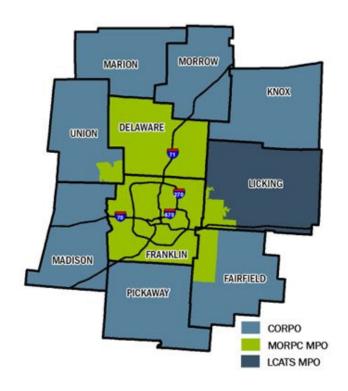
CORPO serves as central Ohio's (RTPO). The six RTPOs in Ohio are responsible for regional transportation planning in coordination with local stakeholders, Ohio Metropolitan Planning Organizations (MPOs) and ODOT in designated areas outside urbanized areas.

CORPO includes seven counties and is staffed by MORPC and is guided by both a CORPO committee and county-level subcommittees.

#### Long-Range and Short-Range Planning

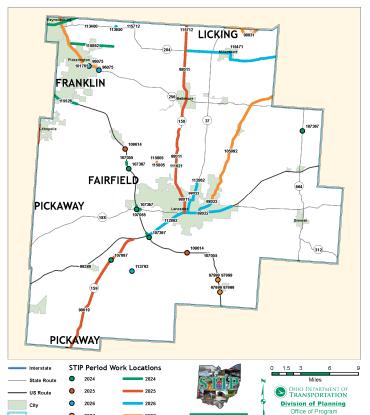
CORPO's long-range planning document is the CORPO Transportation Plan (CTP). The first iteration of this plan was adopted in June 2018. RTPOs like CORPO are required to produce a long-range transportation plan every 5 years. A new CTP will be produced later this year.

The CORPO TIP is four-year program of projects and strategies implementing the near-term priorities in the CTP. The FY2024-2027 TIP includes transportation projects proposed for construction from July 2024 through June 2027.

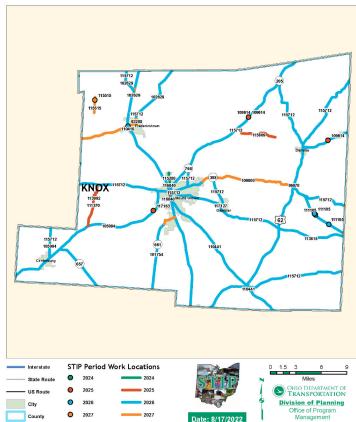




2024 - 2027 Construction Projects FAIRFIELD County



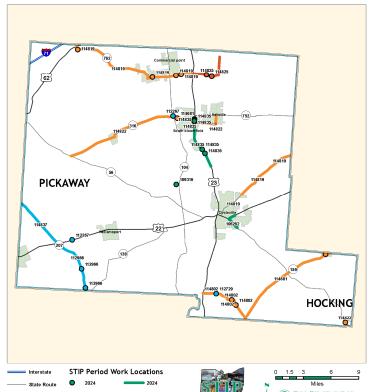
2024 - 2027 Construction Projects KNOX County



- Maps detailing the TIP projects in each CORPO county show where construction is planned and the year for which it is scheduled.
- The numbers on the maps correspond to the project ID on the TIP list.
- You can look up information about any of these projects in the tables in the CORPO TIP document.



2024 - 2027 Construction Projects PICKAWAY County

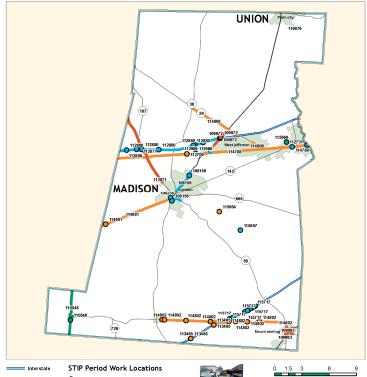


Date: 8/17/2022

TRANSPORTATION

Division of Planning

2024 - 2027 Construction Projects MADISON County

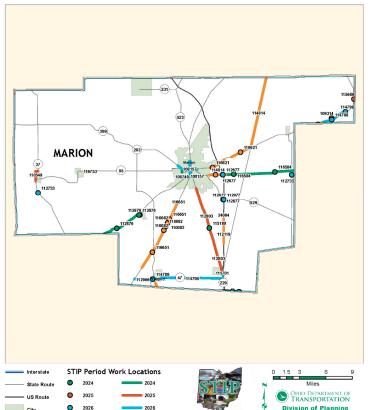


TRANSPORTATION

- Maps detailing the TIP projects in each CORPO county show where construction is planned and the year for which it is scheduled.
- The numbers on the maps correspond to the project ID on the TIP list.
- You can look up information about any of these projects in the tables in the CORPO TIP document.

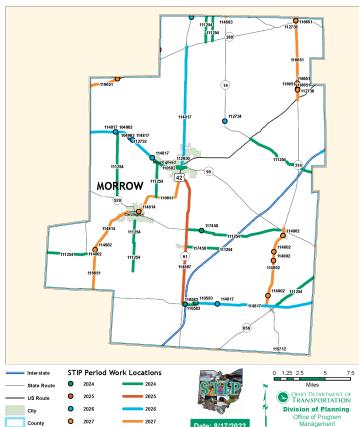


2024 - 2027 Construction Projects MARION County



Office of Program

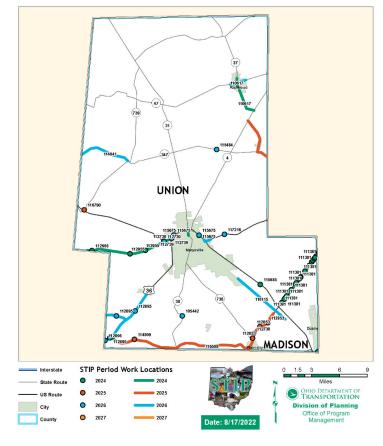
2024 - 2027 Construction Projects MORROW County



- Maps detailing the TIP projects in each CORPO county show where construction is planned and the year for which it is scheduled.
- The numbers on the maps correspond to the project ID on the TIP list.
- You can look up information about any of these projects in the tables in the CORPO TIP document.







- Maps detailing the TIP projects in each CORPO county show where construction is planned and the year for which it is scheduled.
- The numbers on the maps correspond to the project ID on the TIP list.
- You can look up information about any of these projects in the tables in the CORPO TIP document.





### **Nicholas T. Gill**

**Transportation Director** 

ngill@morpc.org

P. 614.233.4151

111 Liberty Street, Suite 100 Columbus, OH 43215

www.morpc.org